

Emerging Issues for Air Navigation Services

The role of civil / military coordination in respect of ANS Performance

Dr. Francis SCHUBERT

International Conference on Contemporary Issues
New Delhi, India
April 21 - 25



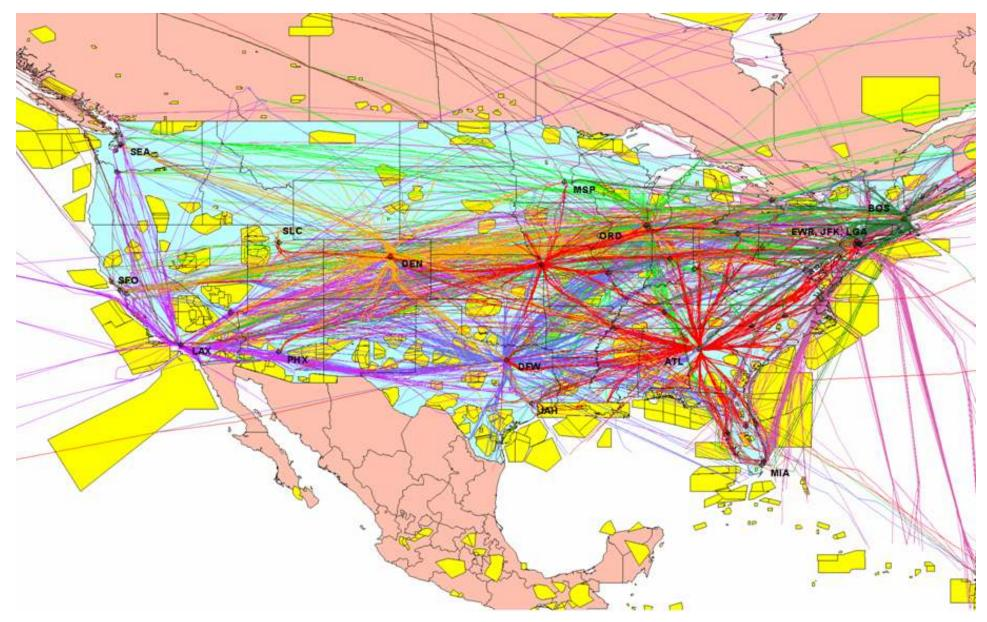
Shortcomings of the present ANS system

- The Air Navigation Services system worldwide has been stretched to its limits in many respects
- Overcoming the limitations of the present system will require new approaches under the ICAO CNS/ATM vision
- Operational and technical solutions alone will not solve the shortcomings of the current system.
- Built-in institutional deficiencies also need to be addressed, including the civil-military relationship



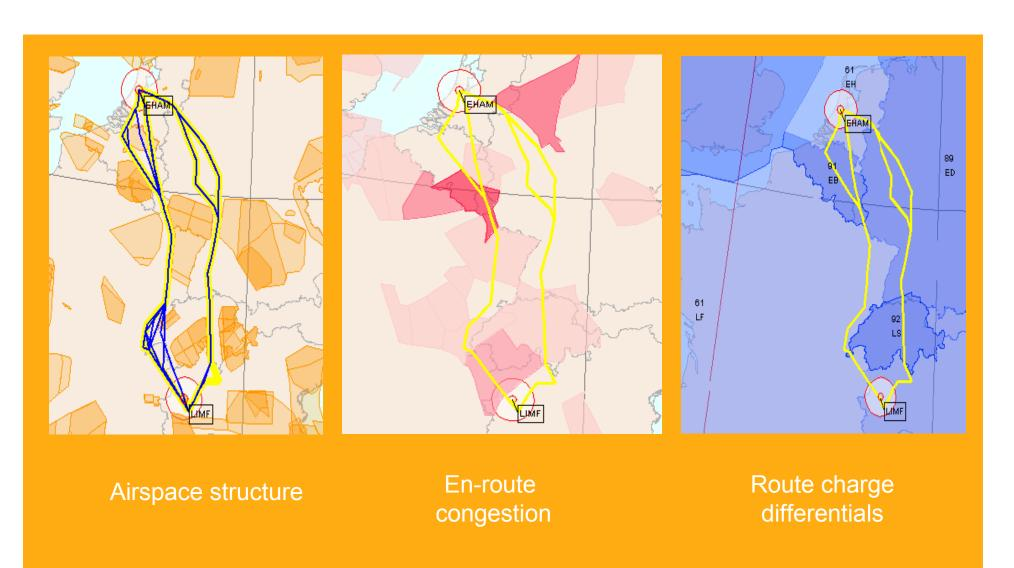


Source EUROCONTROL PRR 8



Source John Walker Group

Flight-efficiency: Example: Amsterdam to Turin



Flight inefficiencies: € 1.0 – 1.5 billion Source EUROCONTROL

Airspace Management

- "Airspace Management means a planning function with the primary objective of maximising the utilisation of available airspace by dynamic time-sharing and, at times, the segregation of airspace among various categories of users based on short term needs."
- "Flexible Use of Airspace (FUA) is an airspace management concept which determines that airspace should not be designated as either pure civil or military airspace, but rather considered as one continuum in which all users requirements have to be accommodated to the maximum extent possible."
 - Draft European Commission Directive laying down the implementation rules for the Flexible Use of Airspace (December 1, 2004, ed. 1.6)



Airspace Management Levels

SRATEGIC ASM LEVEL 1

Definition and review of national airspace policy and ASM rules

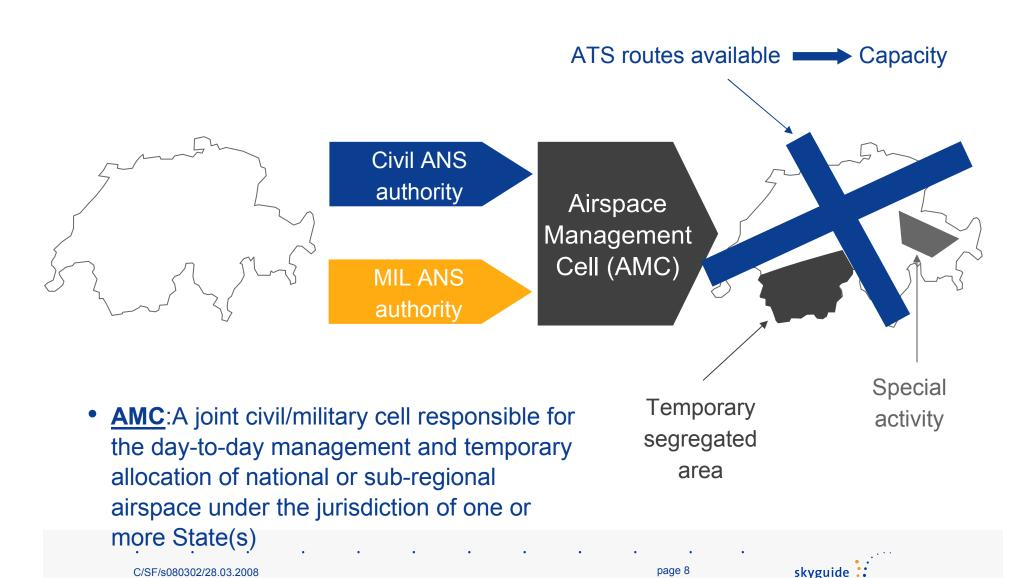
PRE-TACTICAL ASM – LEVEL 2

Conduct of operational management agreement between civil & military authorities involved

TACTICAL ASM LEVEL 3

On the day activation / de-activation or real-time allocation of airspace

Airspace allocation



Airspace Management: Terminology

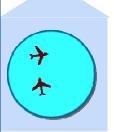
- 'airspace reservation' means a defined volume of airspace normally under the jurisdiction of one aviation authority and temporarily reserved, by common agreement, for exclusive use by another aviation authority.
- 'airspace restriction' means a defined volume of airspace taking the form of:
 - danger area: an airspace of defined dimensions within which activities dangerous to the flight of aircraft may exist at specified times; or
 - restricted area: an airspace of defined dimensions, above the land areas or territorial waters of a State, within which the flight of aircraft is restricted in accordance with certain specified conditions; or
 - prohibited area: an airspace of defined dimensions, above the land areas or territorial waters of a State, within which the flight of aircraft is prohibited.
- 'conditional route' (CDR) means an ATS route or a portion thereof which can be planned and used under specified conditions.
 - Draft European Commission Directive laying down the implementation rules for the Flexible Use of Airspace (December 1, 2004, ed. 1.6)

skyguide

Type of Area	Definition	Potential Class of Manageability
Temporary Reserved Area (TRA)	Defined volume of airspace temporarily reserved for specific activities, but through which civil and other traffic may be allowed to transit under ATC clearance	AMC-manageable
Temporary Segregated Area (TSA)		AMC-manageable
Cross Border Area (CBA)	TSA established over international boundaries	AMC-manageable
Restricted Area (R)	Airspace volume of defined dimensions within which the flight is restricted in accordance with specific conditions	•
Danger Area (D)	Airspace volume of defined dimensions within which activities dangerous to the flight of aircraft may exist at specified times.	AMC-manageable Non-AMC-manageable Non-manageable
Prohibited Area (P)	Airspace volume of defined dimensions within which the flight of aircraft is prohibitied	Non-manageable

Conditional Route Level	Availability for Flight Planning AND ATC Purposes	Available to ATC ONLY (e.g. airborne rerouting)
CDR-1	Always available during published times in the national AIP, unless closed during the pre-tactical phase	
CDR-2	NOT available for planning unless it is opened during the pre-tactical phase. The route is available for flight planning during the CDR-2 periods when published in CRAM messages issued by CFMU one day in advance	Available when closed for flight planning – subject to coordination with the military controlling unit
CDR-3	Never available for flight planning	

Segregated systems





2 ATC systems

Poor data exchange and different functions.

MIL ATC unit co-located with Air Defence Unit.

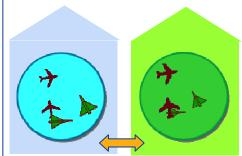
CIV ATC Unit located remotely.

Displayed radar data differs between MIL and CIV units.

No direct communication between MIL and CIV positions.

Coordination ensured through third party.

Integrated system Segregated units



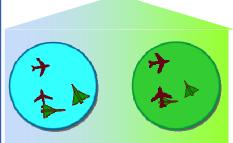
MIL ATC Unit stand alone, located remotely from CIV ATC Unit.

MIL and CIV ATC systems have similar functions

Good level of data exchange.

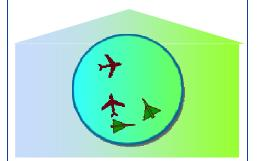
Displayed radar data same between MIL and CIV ATC Units

Single ATC system Co-located units



One ATC system

MIL and CIV sectors colocated in same OPS room or same building Single ATC system Single ATC unit



ATC service to MIL and CIV traffic provided by the same ATC sector

Effectiveness of Flexible Use of Airspace

EUROCONTROL / Performance Review Commission Evaluation of civil/military airspace utilisation November 2007

